

Government Gazette

of the State of
New South Wales

Number 311 - Crown Land Friday, 16 August 2024

The New South Wales Government Gazette is the permanent public record of official NSW Government notices. It can also contain local council, non-government and other notices.

Each notice in the Government Gazette has a unique reference number that appears in parentheses at the end of each page of the notice and can be used as a reference for that notice. For example, [NSWGG-2024-10-1].

The Gazette is compiled by the Parliamentary Counsel's Office and published on the NSW Government Gazette website (www.gazette.legislation.nsw.gov.au) under the authority of the NSW Government. The website contains a permanent archive of past Gazettes.

To submit a notice for gazettal, visit the website.

By AuthorityGovernment Printer

ORDER

TRANSFER OF CROWN ROAD TO A COUNCIL

In pursuance of the provisions of Section 152(I) of the *Roads Act 1993*, the Crown Road specified in Schedule 1 is transferred to the roads authority specified in Schedule 2 hereunder as from the date of publication of this notice and as from that date the road specified in Schedule 1 ceases to be a Crown road.

The Hon. Stephen Kamper MP Minister for Lands and Water

Schedule 1

Parish: Goolma County Bligh Land District: Mudgee

LGA: Mid-Western Regional

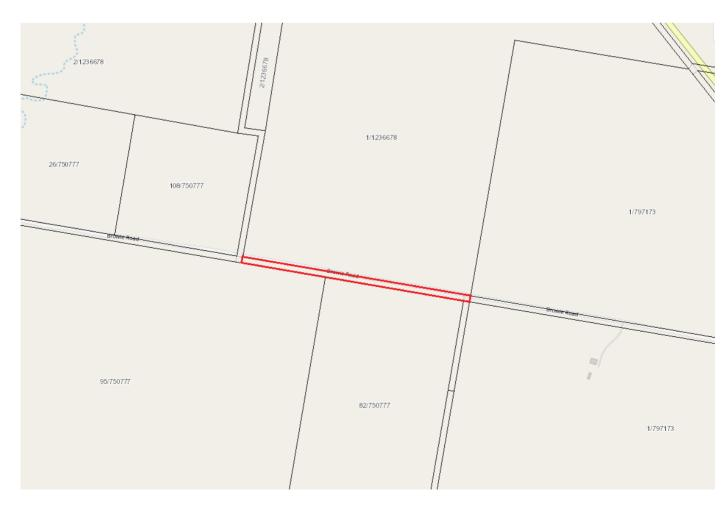
Description: Crown road South of Lot 1 DP 1236678, as shown in red outline on the diagram below and comprising an area

of approx. 14800m2 classified Non urban.

Schedule 2

Roads Authority: Mid-Western Regional Council

File Reference: 24/05998



ORDER

TRANSFER OF CROWN ROAD TO A COUNCIL

In pursuance of the provisions of Section 152(I) of the *Roads Act 1993*, the Crown Road specified in Schedule 1 is transferred to the roads authority specified in Schedule 2 hereunder as from the date of publication of this notice and as from that date the road specified in Schedule 1 ceases to be a Crown road.

The Hon. Stephen Kamper MP Minister for Lands and Water

Schedule 1

Parish: Bulladoran
County Lincoln
Land District: Dubbo

LGA: Dubbo Regional

Description: Crown road west of Lot 453 DP 705249, as shown in red outline on the diagram below and comprising an area of

approx. 1200m2 classified Urban.

Schedule 2

Roads Authority: Dubbo Regional Council

File Reference: 24/06107



ORDER

Transfer of Crown Road to a Roads Authority

In pursuance of the provisions of Section 152I of the *Roads Act 1993*, the Crown road specified in Schedule 1 is transferred to the roads authority specified in Schedule 2 hereunder as from the date of publication of this notice and as from that date the road specified in Schedule 1 ceases to be a Crown road.

The Hon. Stephen Kamper, MP Minister for Lands and Property

SCHEDULE 1

Parish: Moruya
County: Dampier
Land District: Bega
LGA: Eurobodalla

DESCRIPTION: Part of Crown Road North of Lot 11 DP 1008755 as shown outlined by

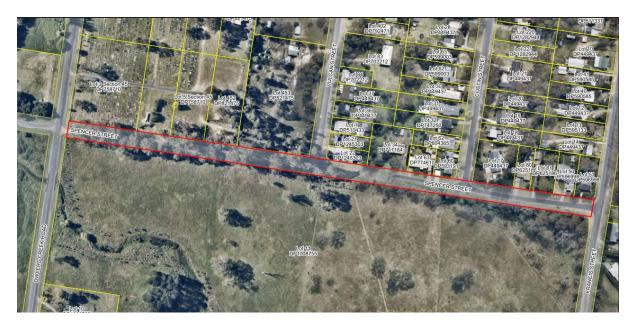
red colour in diagram below as, approx. 12762sqm.

SCHEDULE 2

Roads Authority: Eurobodalla Shire Council

ESC Ref: S023-T00011

DPHI – Crown Lands Ref: 24/03174 – W647197



DEDICATION OF CROWN LAND AS PUBLIC ROAD

Pursuant to Section 12, of the *Roads Act 1993*, the Crown land described hereunder is, from the date of publication of this notice, dedicated as public road. The public road hereby dedicated is declared to be a Crown road within the meaning of the Roads Act 1993.

The Hon. Stephen Kamper, MP Minister for Lands and Property

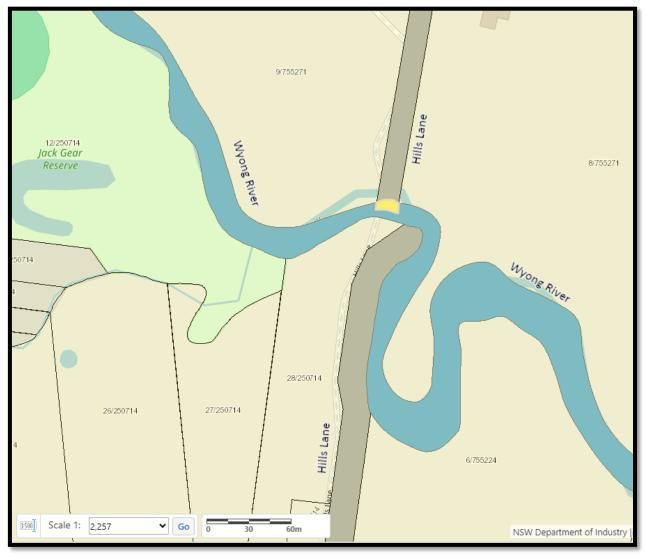
Description

The bed of Wyong River fronting Hills Lane and extending south to the middle thread of the waterway as shown by yellow shading in the diagram below.

Locality - Yarramalong
Parish – Wyong
County – Northumberland
Land District – Maitland
Local Government Area – Central Coast

Note: The affected part of Reserve 56146 from Sale or Lease Generally, notified 11 May 1923 (Folio 2253) is hereby revoked being the bed of Wyong River (as per the description) and shown by the yellow highlighted area in the diagram below.

File reference 23/07120



ORDER

Transfer of a Crown Road to a Council

In pursuance of the provisions of Section 152I, Roads Act 1993, the Crown road specified in Schedule 1 is transferred to the Roads Authority specified in Schedule 2, hereunder, as from the date of publication of this notice and as from that date, the road specified in Schedule 1 ceases to be a Crown road.

The Hon. Stephen Kamper, MP

Minister for Lands and Property

SCHEDULE 1

Parish – Eglington and Wyong

County – Northumberland

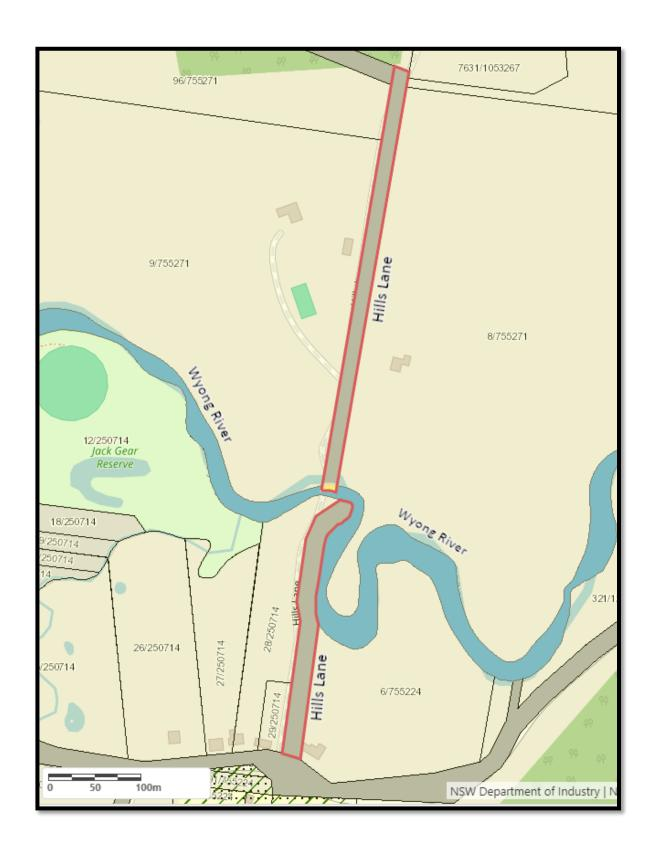
Land District – Maitland

Local Government Area - Central Coast

Crown public road known as Hills Lane at Yarramalong, as shown on the diagram below by red edge and grey shading with the first part commencing at the intersection of Yarramalong Road extending north for approximately 292 m and terminating at the Wyong River and second part commencing at the middle thread of Wyong River shown by red edge and combination yellow and grey shading extending north for approximately 467m on the diagram below comprising a total area of approximately 15,963m².

SCHEDULE 2

Roads Authority: Central Coast Council Lands File Reference: 23/07120



${\it CROWN LAND MANAGEMENT\ ACT\ 2016} \\ {\it NOTICE-CROWN\ LAND\ TO\ BE\ USED\ OR\ OCCUPIED\ FOR\ OTHER\ PURPOSE\ UNDER\ S\ 2.18(2)(b)}$

Pursuant to section 2.18(2)(b) of the Crown Land Management Act 2016, the Crown land specified in Column 2 of the following Schedule is proposed to be used or occupied under a relevant interest granted for the purpose(s) specified in Column 1 of the following Schedule.

The Hon. Stephen Kamper MP Minister for Lands and Property

Column 1

Grazing (relevant interest - Licence 645521)

Schedule

Column 2

Reserve No. 28036

Public Purpose: Trigonometrical Purposes

Notified: 3-Aug-1898

File Reference: R28036/PURP001/001

Column 1

Access (relevant interest - Licence 644016) Driveway (relevant interest - Licence 644016)

Schedule

Column 2

Reserve No. 752817

Public Purpose: Future Public Requirements

Notified: 29-Jun-2007

File Reference: R752817/PURP002/001

Column

Business Purposes (relevant interest - Licence 645330) Car Park (relevant interest - Licence 645330) Catering (relevant interest - Licence 645330)

Club House (relevant interest - Licence 645330)

Erection Of Signs (relevant interest - Licence 645330)

 $Golf\ Course\ (relevant\ interest\ -\ Licence\ 645330)$

Landscaping (relevant interest - Licence 645330)

Shed (relevant interest - Licence 645330)

Storage Shed (relevant interest - Licence 645330)

Schedule

Column 2

Reserve No. 89908

Public Purpose: Public Recreation

Notified: 3-Sep-1976

File Reference: R89908/PURP001/001

Column 1

Business Purposes (relevant interest - Licence 645330)

Car Park (relevant interest - Licence 645330)

Catering (relevant interest - Licence 645330)

Club House (relevant interest - Licence 645330)

Erection Of Signs (relevant interest - Licence 645330)

Golf Course (relevant interest - Licence 645330)

Landscaping (relevant interest - Licence 645330)

Shed (relevant interest - Licence 645330)

Storage Shed (relevant interest - Licence 645330)

Schedule

Column 2

Reserve No. 1011748

Public Purpose: Access And Public Requirements, Rural Services, Tourism Purposes And Environmental And Heritage Conservation

Notified: 18-Aug-2006

File Reference: R1011748/PURP012/001

Column 1

Dam (relevant interest - Licence 641511) Grazing (relevant interest - Licence 641511)

Schedule

Column 2

Reserve No. 95610

Public Purpose: Rubbish Depot

Notified: 2-Oct-1981

File Reference: R95610/PURP001/001

Dam (relevant interest - Licence 641511)

Dam (relevant interest - Licence 641511)

Schedule

Column 2

Reserve No. 82907

Public Purpose: Future Public Requirements

Notified: 18-Nov-1960

File Reference: R82907/PURP001/001

Schedule

Column 2

Reserve No. 755314

Public Purpose: Future Public Requirements

Notified: 29-Jun-2007

File Reference: R755314/PURP001/001

Schedule

Column 1

Column 1

Access (relevant interest - Licence 645416) Drainage (relevant interest - Licence 645416)

Schedule Column 2

Reserve No. 1028668

Public Purpose: Rural Services, Environmental Protection,

Government Purposes Notified: 13-Aug-2010

File Reference: R1028668/PURP001/001

Schedule

Column 1

Access (relevant interest - Licence 645416) Drainage (relevant interest - Licence 645416)

Column 2

Reserve No. 97456

Public Purpose: Future Public Requirements

Notified: 28-Sep-1984

File Reference: R97456/PURP001/001

Column 1

Bank Stabilisation Works (relevant interest - Licence 646786)

Schedule

Column 2

Reserve No. 56146 Public Purpose: Generally Notified: 11-May-1923

File Reference: R56146/PURP1161/001

Schedule

Column 1Bank Stabilisation Works (relevant interest - Licence 646786)

Column 2

Reserve No. 1011268

Public Purpose: Future Public Requirements

Notified: 3-Feb-2006

File Reference: R1011268/PURP1251/001

Schedule

Column 1

Bank Stabilisation Works (relevant interest - Licence 646786)

Column 2

Reserve No. 1011528

Public Purpose: Access And Public Requirements, Tourism Purposes

And Environmental And Heritage Conservation

Notified: 9-Jun-2006

File Reference: R1011528/PURP035/001

Schedule

Column 1

Golf Course (relevant interest - Licence 643094)

Column 2

Reserve No. 84085

Public Purpose: Future Public Requirements

Notified: 23-Nov-1962

File Reference: R84085/PURP001/001

Column 1

Recreation (relevant interest - Licence 644244)

Recreation (relevant interest - Licence 644244)

Schedule

Column 2

Reserve No. 750227

Public Purpose: Future Public Requirements

Notified: 29-Jun-2007

File Reference: R750227/PURP003/001

Schedule

Column 2

Reserve No. 1012388

Public Purpose: Access And Public Requirements, Rural Services, Tourism Purposes And Environmental And Heritage Conservation

Notified: 15-Sep-2006

File Reference: R1012388/PURP011/001

ORDER

TRANSFER OF A CROWN ROAD TO A ROADS AUTHORITY

In pursuance of the provisions of Section 152I of the *Roads Act 1993*, the Crown road specified in Schedule 1 is transferred to the roads authority specified in Schedule 2 hereunder, and as from the date of publication of this notice, the road specified in Schedule 1 ceases to be a Crown road.

The Hon. Stephen Kamper MP

Minister for Lands and Property

Schedule 1

Parish - Moruya County - Dampier

Land District - Moruya Locality - Moruya

LGA: Eurobodalla

DESCRIPTION: Unformed Crown Road between Princes Highway and Maluka Avenue Moruya. Adjacent to Lot 1 DP 784401 as shown below in yellow being approximately 12,219.6m2.



Schedule 2

Roads Authority: Eurobodalla Shire Council Council's Ref: Land ID - 22545 Crown Lands Ref: 24/04346 – W646417

CROWN LAND MANAGEMENT ACT 2016 NOTICE - CROWN LAND TO BE USED OR OCCUPIED FOR OTHER PURPOSE UNDER S 2.18(2)(b)

Pursuant to section 2.18(2)(b) of the Crown Land Management Act 2016, the Crown land specified in Column 2 of the following Schedule is proposed to be used or occupied under a relevant interest granted for the purpose(s) specified in Column 1 of the following Schedule.

The Hon. Stephen Kamper MP Minister for Lands and Property

Column 1

Communication Facilities (relevant interest - Licence 671349)

Access (relevant interest - Licence 671349)

Communication Facilities (relevant interest - Licence 671350)

Access (relevant interest - Licence 671350)

Schedule

Column 2

Dedication No. 1021768

Public Purpose: General Cemetery

Notified: 29-Apr-1881

File Reference: R1021768/PURP001/001

Column 1

Communication Facilities (relevant interest - Licence 671364)

Access (relevant interest - Licence 671364)

Communication Facilities (relevant interest - Licence 671365)

Access (relevant interest - Licence 671365)

Communication Facilities (relevant interest - Licence 671366)

Access (relevant interest - Licence 671366)

Schedule

Column 2

Reserve No. 752578

Public Purpose: Future Public Requirements

Notified: 29-Jun-2007

File Reference: R752578/PURP001/001

Column 1

Communication Facilities (relevant interest - Licence 671359)

Access (relevant interest - Licence 671359)

Communication Facilities (relevant interest - Licence 671360)

Access (relevant interest - Licence 671360)

Communication Facilities (relevant interest - Licence 671361)

Access (relevant interest - Licence 671361)

Schedule

Column 2

Reserve No. 90674

Public Purpose: Public Recreation

Notified: 24-Dec-1976

File Reference: R90674/PURP003/001

Column

Communication Facilities (relevant interest - Licence 671347)

Access (relevant interest - Licence 671347)

Communication Facilities (relevant interest - Licence 671348)

Access (relevant interest - Licence 671348)

Schedule

Column 2

Reserve No. 87267

Public Purpose: Public Recreation, Preservation Of Fauna

Notified: 11-Jul-1969

File Reference: R87267/PURP001/001

Column 1

Communication Facilities (relevant interest - Licence 671354)

Access (relevant interest - Licence 671354)

Communication Facilities (relevant interest - Licence 671355)

Access (relevant interest - Licence 671355)

Communication Facilities (relevant interest - Licence 671356)

Access (relevant interest - Licence 671356)

Schedule

Column 2

Reserve No. 620

Public Purpose: Trigonometrical Purposes

Notified: 29-Aug-1881

File Reference: R620/PURP003/001

Column 1

Communication Facilities (relevant interest - Licence 671335)

Access (relevant interest - Licence 671335)

Communication Facilities (relevant interest - Licence 671338)

Access (relevant interest - Licence 671338)

Communication Facilities (relevant interest - Licence 671339)

Access (relevant interest - Licence 671339)

Schedule

Column 2

Reserve No. 39508

Public Purpose: Trigonometrical Purposes

Notified: 5-Aug-1905

File Reference: R39508/PURP002/001

Access (relevant interest - Licence 671230)

Schedule

Column 2

Reserve No. 56353

Public Purpose: Preservation And Growth Of Timber, Public

Notified: 31-Aug-1923

File Reference: R56353/PURP004/001

Column 1

Communication Facilities (relevant interest - Licence 671230) Access (relevant interest - Licence 671230)

Schedule

Column 2

Reserve No. 98002

Public Purpose: Water Supply

Notified: 3-Jan-1986

File Reference: R98002/PURP002/001

Schedule

Column 1

Communication Facilities (relevant interest - Licence 671277)

Access (relevant interest - Licence 671277)

Column 2

Reserve No. 96380

Public Purpose: Bush Fire Brigade Purposes

Notified: 8-Oct-1982

File Reference: R96380/PURP002/001

Schedule

Column 2

Reserve No. 85322

Public Purpose: Trigonometrical Purposes

Notified: 7-May-1965

File Reference: R85322/PURP001/001

Column 1

Communication Facilities (relevant interest - Licence 671293)

Access (relevant interest - Licence 671293)

Communication Facilities (relevant interest - Licence 671298)

Access (relevant interest - Licence 671298)

Communication Facilities (relevant interest - Licence 671301)

Access (relevant interest - Licence 671301)

Schedule

Column 2

Reserve No. 31309

Public Purpose: Public Recreation

Notified: 11-Aug-1900

File Reference: R31309/PURP001/001

Column 1

Communication Facilities (relevant interest - Licence 671317)

Access (relevant interest - Licence 671317)

Communication Facilities (relevant interest - Licence 671318)

Access (relevant interest - Licence 671318)

Communication Facilities (relevant interest - Licence 671319)

Access (relevant interest - Licence 671319)

CROWN LAND MANAGEMENT ACT 2016 REVOCATION OF RESERVATION OF CROWN LAND

Pursuant to Section 2.11 of the *Crown Land Management Act 2016*, the reservation of Crown land specified in Column 1 of the Schedule hereunder is revoked to the extent specified in Column 2 of the Schedule hereunder.

The Hon. Stephen Kamper, MP Minister for Lands and Property

Schedule

Column 1

Reserve No: 21587 Land District: Cobar

Local Government Area: Cobar

Locality: Sandy Creek

Public Purpose: Travelling Stock Route

Notified: 13 October 1894 File Reference: WLL6879-1#01 Column 2

The part of reserve 21587 in the northern part

of Lot 3734 DP 766147.

Parish Kelena County Booroondarra.

Area: about 505 ha

This part co-exists with Western Lands Lease

6879

CROWN LAND MANAGEMENT ACT 2016 APPOINTMENT OF CROWN LAND MANAGER

Pursuant to clause 3.3 of Part 3 to the *Crown Land Management Act 2016*, the persons specified in Schedule 1 hereunder are appointed, for the terms of office specified in that Schedule, as Crown land manager of the land referred to in Schedule 2.

It is a condition of the appointment that the employees, contractors, volunteers and board members of the appointed organisation specified in Column 1 must comply with the Department of Planning, Housing and Infrastructure - Crown Lands *Crown reserve code of conduct: for non-council Crown land managers and commons trusts* (as may be amended or replaced from time to time) when performing duties as Crown land manager.

The Hon. Stephen Kamper MP	
Minister for Lands and Property	
	Schedule 1
Dundee Community Centre (R91271) Reserve	
For a term commencing the day of this notice	
D N 1040212	Schedule 2
Reserve No. 1040212	
Reserve Purpose: Public Recreation	
Notified: 14-Oct-2022	
File Reference: R1040212/MGT001/001	

CROWN LAND MANAGEMENT ACT 2016 NOTICE - CROWN LAND TO BE USED OR OCCUPIED FOR OTHER PURPOSE UNDER S 2.18(2)(b)

Pursuant to section 2.18(2)(b) of the Crown Land Management Act 2016, the Crown land specified in Column 2 of the following Schedule is proposed to be used or occupied under a relevant interest granted for the purpose(s) specified in Column 1 of the following Schedule.

The Hon. Stephen Kamper MP Minister for Lands and Property

Column 1

Berthing Area (relevant interest - 644565) Piles (relevant interest - 644565) Pontoon (relevant interest - 644565) Ramp (relevant interest - 644565) Reclamation (relevant interest - 644565) Residence (relevant interest - 644565) Seawall (relevant interest - 644565)

Schedule

Column 2

Reserve No. 56146 Public Purpose: Generally Notified: 11-May-1923

File Reference: R56146/PURP1159/001

Column 1

Berthing Area (relevant interest - 644565) Piles (relevant interest - 644565) Pontoon (relevant interest - 644565) Ramp (relevant interest - 644565) Reclamation (relevant interest - 644565) Residence (relevant interest - 644565) Seawall (relevant interest - 644565)

Schedule

Column 2

Reserve No. 1011268 Public Purpose: Future Public Requirements Notified: 3-Feb-2006

File Reference: R1011268/PURP1249/001

Column 1

Boatshed (relevant interest - 624634) Landing/Platform (relevant interest - 624634) Ramp (Solid) (relevant interest - 624634) Sliprails (relevant interest - 624634) Steps (relevant interest - 624634)

Schedule

Column 2

Reserve No. 56146 Public Purpose: Generally Notified: 11-May-1923

File Reference: R56146/PURP1160/001

Column 1

Boatshed (relevant interest - 624634) Landing/Platform (relevant interest - 624634) Ramp (Solid) (relevant interest - 624634) Sliprails (relevant interest - 624634) Steps (relevant interest - 624634)

Schedule

Column 2

Reserve No. 1011268

Public Purpose: Future Public Requirements

Notified: 3-Feb-2006

File Reference: R1011268/PURP1250/001

Column 1

Jetty (relevant interest - 628482) Piles (relevant interest - 628482) Pontoon (relevant interest - 628482) Ramp (Solid) (relevant interest - 628482) Ramp (Timber) (relevant interest - 628482)

Schedule

Column 2

Reserve No. 56146 Public Purpose: Generally Notified: 11-May-1923

File Reference: R56146/PURP1162/001

Column 1

Jetty (relevant interest - 628482) Piles (relevant interest - 628482) Pontoon (relevant interest - 628482) Ramp (Solid) (relevant interest - 628482) Ramp (Timber) (relevant interest - 628482)

Schedule

Column 2

Reserve No. 1011268

Public Purpose: Future Public Requirements

Notified: 3-Feb-2006

File Reference: R1011268/PURP1252/001

Berthing Area (relevant interest - 631631) Jetty (relevant interest - 631631) Piles (relevant interest - 631631) Ramp (relevant interest - 631631) Reclamation (relevant interest - 631631) Seawall (relevant interest - 631631)

Schedule

Column 2

Reserve No. 56146 Public Purpose: Generally Notified: 11-May-1923

File Reference: R56146/PURP1163/001

Column 1

Berthing Area (relevant interest - 631631) Jetty (relevant interest - 631631) Piles (relevant interest - 631631) Ramp (relevant interest - 631631) Reclamation (relevant interest - 631631) Seawall (relevant interest - 631631)

Schedule

Column 2

Reserve No. 1011268

Public Purpose: Future Public Requirements

Notified: 3-Feb-2006

File Reference: R1011268/PURP1253/001

CROWN LAND MANAGEMENT ACT 2016 APPOINTMENT OF STATUTORY LAND MANAGER BOARD MEMBERS

Pursuant to clause 4(1) of Schedule 5 to the Crown Land Management Act 2016, the persons specified in Column 1 of the Schedule hereunder are appointed, for the terms of office specified in that Column, as board members for the statutory land manager specified opposite in Column 2, which has been appointed as Crown land manager of the land referred to in Column 3 of the Schedule. It is a condition of the appointment that the board member must comply with the Department of Planning, Housing and Infrastructure - Crown Lands Crown reserve code of conduct: For non-council Crown land managers and commons trusts (as may be amended or replaced from time to time).

The Hon. Stephen Kamper MP Minister for Lands and Property

Schedule

Column 1 Mr Douglas Peter Freeth (re-appointment)

Mr James Lindsay Meers (re-appointment)

For a term commencing 12-Sep-2024 and expiring 11-Sep-2029

Column 2

Collie Recreation Reserve Land Manager

Column 3 Reserve No. 79169

Purpose: Public Recreation Notified: 7-Dec-1956

File Reference: SLM/APP929/001

CROWN LAND MANAGEMENT ACT 2016 APPOINTMENT OF STATUTORY LAND MANAGER BOARD MEMBERS

Pursuant to clause 4(1) of Schedule 5 to the Crown Land Management Act 2016, the persons specified in Column 1 of the Schedule hereunder are appointed, for the terms of office specified in that Column, as board members for the statutory land manager specified opposite in Column 2, which has been appointed as Crown land manager of the land referred to in Column 3 of the Schedule. It is a condition of the appointment that the board member must comply with the Department of Planning, Housing and Infrastructure - Crown Lands Crown reserve code of conduct: For non-council Crown land managers and commons trusts (as may be amended or replaced from time to time).

The Hon. Stephen Kamper MP Minister for Lands and Property

Schedule

Mr Douglas John Weir

Mr Robert William Logg

Ms Sarah Hanlon

Column 1

Column 2

West Wyalong Showground Reserve Land Manager

Column 3

Reserve No. 590083 Purpose:

Showground

Notified: 29-Nov-1911

File Reference: SLM/APP910/001

For a term commencing date of this notice and expiring 28-Jan-2026

CROWN LAND MANAGEMENT ACT 2016 APPOINTMENT OF STATUTORY LAND MANAGER BOARD MEMBERS

Pursuant to clause 4(1) of Schedule 5 to the *Crown Land Management Act 2016*, the persons specified in Column 1 of the Schedule hereunder are appointed, for the terms of office specified in that Column, as board members for the statutory land manager specified opposite in Column 2, which has been appointed as Crown land manager of the land referred to in Column 3 of the Schedule. It is a condition of the appointment that the board member must comply with the Department of Planning, Housing and Infrastructure - Crown Lands *Crown reserve code of conduct: For non-council Crown land managers and commons trusts* (as may be amended or replaced from time to time).

The Hon. Stephen Kamper MP Minister for Lands and Property

Column 1

Ms Philippa Muhm

Mrs Elizabeth Deborah Irvine (re-appointment)

Mr Mathew Davis

Mr Kevin William Porter (re-appointment)

For a term commencing 12-Sep-2024 and expiring 11-Sep-2029

Schedule

Column 2

Yetholme Recreation Reserve Land Manager Column 3

Reserve No. 45152 Purpose:

Public Recreation Notified: 13-Apr-1910

File Reference: SLM/APP967/001

CROWN LAND MANAGEMENT ACT 2016 APPOINTMENT OF CROWN LAND MANAGER

Pursuant to clause 3.3 of Part 3 to the *Crown Land Management Act 2016*, the persons specified in Schedule 1 hereunder are appointed, for the terms of office specified in that Schedule, as Crown land manager of the land referred to in Schedule 2.

It is a condition of the appointment that the performance of duties as Crown land manager must be in compliance with the code of conduct adopted under section 440 of the *Local Government Act 1993*.

The Hon. Stephen Kamper MP	
Minister for Lands and Property	
	Schedule 1
Carrathool Shire Council (ABN: 86008844676)	
For a term commencing the day of this notice	
,	Schedule 2
Reserve No. 65264	
Reserve Purpose: Public Recreation	
Notified: 17-May-1935	
File Reference: R65264/MGT002/001	

CROWN LAND MANAGEMENT ACT 2016 RESERVE OF CROWN LAND

Pursuant to section 2.8 of the *Crown Land Management Act 2016*, the Crown land specified in Column 1 of the following Schedule is reserved for the purpose(s) as specified opposite in Column 2 of the Schedule.

The Hon. Stephen Kamper MP Minister for Lands and Property

Column 1

Land District: Moss Vale

Local Government Area: Wingecarribee

Locality: Bundanoon

Whole Lots: Lot 136 DP 751289

Parish Sutton Forest County Camden

Area: about 827.2 square metres File Reference: R1040834/NEW/002

Notes: Does not revoke underlying reserves

Schedule

Column 2

Reserve No. 1040834

Purpose: Community Purposes