

Government Gazette

of the State of
New South Wales

Number 185 - Crown Land Friday, 09 May 2025

The New South Wales Government Gazette is the permanent public record of official NSW Government notices. It can also contain local council, non-government and other notices.

Each notice in the Government Gazette has a unique reference number that appears in parentheses at the end of each page of the notice and can be used as a reference for that notice. For example, [NSWGG-2024-10-1].

The Gazette is compiled by the Parliamentary Counsel's Office and published on the NSW Government Gazette website (www.gazette.nsw.gov.au) under the authority of the NSW Government. The website contains a permanent archive of past Gazettes.

To submit a notice for gazettal, visit the website.

By AuthorityGovernment Printer

ORDER

TRANSFER OF CROWN ROAD TO A COUNCIL

In pursuance of the provisions of Section 152(I) of the *Roads Act 1993*, the Crown Road specified in Schedule 1 is transferred to the roads authority specified in Schedule 2 hereunder as from the date of publication of this notice and as from that date the road specified in Schedule 1 ceases to be a Crown road.

The Hon. Stephen Kamper MP Minister for Lands and Property

Schedule 1

Parish: Burragurra, County: Northumberland Land District: Windsor, LGA: Cessnock Area: Approximately 27,880m2 Road Type: Non-Urban

Description: Part Public Crown Road known as Wallabahdah Valley Road commencing at the Boree Valley Road intersection, extending in a westerly direction for 1,389.23m to the south eastern corner of Lot 63 DP 755213, as shown by red shading on the diagram below and comprising an area of approx. 27,880m2.



Schedule 2

Roads Authority: Cessnock City Council File Reference: 24/12256

ORDER

TRANSFER OF CROWN ROAD TO A COUNCIL

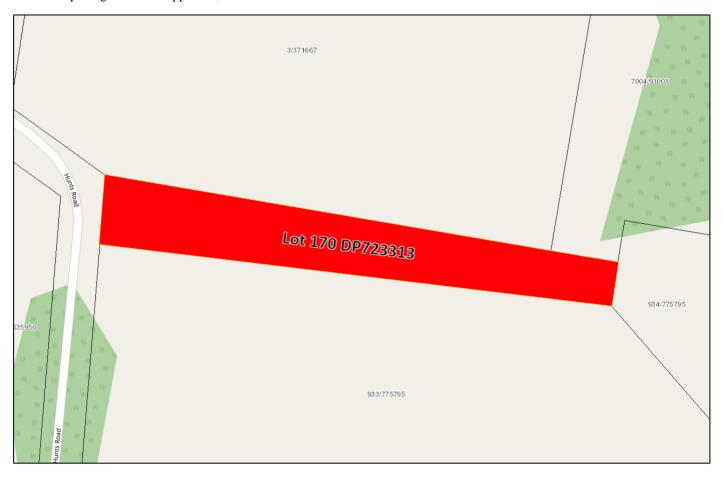
In pursuance of the provisions of Section 152(I) of the *Roads Act 1993*, the Crown Road specified in Schedule 1 is transferred to the roads authority specified in Schedule 2 hereunder as from the date of publication of this notice and as from that date the road specified in Schedule 1 ceases to be a Crown road.

The Hon. Stephen Kamper MP Minister for Lands and Property

Schedule 1

Parish: Stowe, County: Northumberland Land District: Gosford, LGA: Central Coast Area: Approximately 7,878m2 Road Type: Non-Urban

Description: Crown public road at Kulnura known as Lot 170 DP723313 as shown by the red shading on the diagram below and comprising an area of approx. 7,878 m2.



$Schedule\ 2$

Roads Authority: Central Coast Council File Reference: 23/06201#01

ROADS ACT 1993 TRANSFER OF A CROWN ROAD TO A ROADS AUTHORITY

In pursuance of the provisions of Section 152I of the *Roads Act 1993*, the Crown road specified in Schedule 1 is transferred to the roads authority specified in Schedule 2 hereunder, and as from the date of publication of this notice, the road specified in Schedule 1 ceases to be a Crown road.

The Hon. Stephen Kamper MP Minister for Lands and Property

Schedule 1

Parish – Newry County – Raleigh Land District – Grafton Locality – Urunga LGA: Bellingen Shire Council

DESCRIPTION: Crown Public Road as shown in the diagram below outlined in yellow. Approximately 0.1484 ha



Schedule 2

Roads Authority: Bellingen Shire Council Crown Lands Ref: 24/04691#01 W676063

ROADS ACT 1993 TRANSFER OF A CROWN ROAD TO A ROADS AUTHORITY

In pursuance of the provisions of Section 152I of the *Roads Act 1993*, the Crown road specified in Schedule 1 is transferred to the roads authority specified in Schedule 2 hereunder, and as from the date of publication of this notice, the road specified in Schedule 1 ceases to be a Crown road.

The Hon. Stephen Kamper MP Minister for Lands and Property

Schedule 1

Parish – Macquarie County – Macquarie Land District – Grafton Locality – Port Macquarie LGA: Port Macquarie Hastings Council

DESCRIPTION: Crown Public Road as shown on diagram below in yellow. Approximately

1.2839 hectares



Schedule 2

Roads Authority: Port Macquarie Hastings Council Crown Lands Ref: 24/04478#07 W677189

ROADS ACT 1993 TRANSFER OF A CROWN ROAD TO A ROADS AUTHORITY

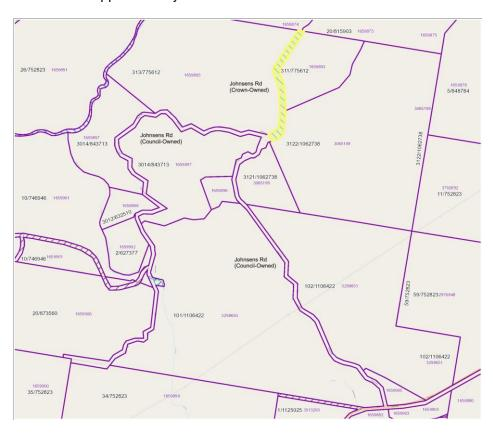
In pursuance of the provisions of Section 152I of the *Roads Act 1993*, the Crown road specified in Schedule 1 is transferred to the roads authority specified in Schedule 2 hereunder, and as from the date of publication of this notice, the road specified in Schedule 1 ceases to be a Crown road.

The Hon. Stephen Kamper MP Minister for Lands and Property

Schedule 1

Parish – Fenton County - Fitzroy Land District - Grafton Locality – Fernbrook LGA: Bellingen Shire Council

DESCRIPTION: Crown Public Road as shown in the diagram below highlighted in yellow. Approximately 1.9414 ha



Schedule 2 Roads Authority: Bellingen Shire Council Crown Lands Ref: 25/00244 W675460

${\it CROWN LAND MANAGEMENT\ ACT\ 2016} \\ {\it NOTICE-CROWN\ LAND\ TO\ BE\ USED\ OR\ OCCUPIED\ FOR\ OTHER\ PURPOSE\ UNDER\ S\ 2.18(2)(b)}$

Pursuant to section 2.18(2)(b) of the Crown Land Management Act 2016, the Crown land specified in Column 2 of the following Schedule is proposed to be used or occupied under a relevant interest granted for the purpose(s) specified in Column 1 of the following Schedule.

The Hon. Stephen Kamper MP Minister for Lands and Property

Schedule

Column 1

Business Purposes (relevant interest - Operation of the Buronga Sandwash Enterprise including production and distribution of sand wash - Lease 642566)

Column 2

Reserve No. 78394

Public Purpose: Travelling Stock

Notified: 9-Mar-1956

File Reference: R78394/PURP002/001

Reserve No. 1013826

Public Purpose: Future Public Requirements

Notified: 29-Jun-2007

File Reference: R1013826/PURP041/001

CROWN LAND MANAGEMENT ACT 2016 NOTICE - CROWN LAND TO BE USED OR OCCUPIED FOR OTHER PURPOSE UNDER S 2.18(2)(b)

Pursuant to section 2.18(2)(b) of the Crown Land Management Act 2016, the Crown land specified in Column 2 of the following Schedule is proposed to be used or occupied under a relevant interest granted for the purpose(s) specified in Column 1 of the following Schedule.

The Hon. Stephen Kamper MP Minister for Lands and Property

Column 1

Deck (relevant interest - Licence 642481)
Jetty (relevant interest - Licence 642481)
Pontoon (relevant interest - Licence 642481)
Ramp (Timber) (relevant interest - Licence 642481)
Seawall (relevant interest - Licence 642481)
Slipway (relevant interest - Licence 642481)
Reclamation (relevant interest - Licence 642481)
Steps (relevant interest - Licence 642481)
Sliprails (relevant interest - Licence 642481)

Schedule

Column 2

Reserve No. 56146 Public Purpose: Generally Notified: 11-May-1923

File Reference: R56146/PURP1378/001

Column 1

Berthing Area (relevant interest - Licence 642567) Piles (relevant interest - Licence 642567) Pontoon (relevant interest - Licence 642567) Ramp (relevant interest - Licence 642567)

Schedule

Column 2

Reserve No. 56146 Public Purpose: Generally Notified: 11-May-1923

File Reference: R56146/PURP1379/001

Column 1

Jetty (relevant interest - Licence 644789) Sliprails (relevant interest - Licence 644789) Slipway (relevant interest - Licence 644789)

Schedule

Column 2

Reserve No. 56146 Public Purpose: Generally Notified: 11-May-1923

File Reference: R56146/PURP1380/001

Column 1

Jetty (relevant interest - Licence 646562) Pontoon (relevant interest - Licence 646562) Ramp (relevant interest - Licence 646562) Reclamation (relevant interest - Licence 646562) Seawall (relevant interest - Licence 646562) Steps (relevant interest - Licence 646562)

Schedule

Column 2

Reserve No. 56146 Public Purpose: Generally Notified: 11-May-1923

File Reference: R56146/PURP1381/001

Column 1

Jetty (relevant interest - Licence 675410)

Schedule

Column 2

Reserve No. 56146 Public Purpose: Generally Notified: 11-May-1923

File Reference: R56146/PURP1382/001

Column 1

Jetty (relevant interest - Licence 642589) Pontoon (relevant interest - Licence 642589) Ramp (relevant interest - Licence 642589) Reclamation (relevant interest - Licence 642589) Seawall (relevant interest - Licence 642589) Sliprails (relevant interest - Licence 642589)

Schedule

Column 2

Reserve No. 56146 Public Purpose: Generally Notified: 11-May-1923

File Reference: R56146/PURP1383/001

Column 1

Berthing Area (relevant interest - Licence 641746) Berthing Area (relevant interest - Licence 641746) Jetty (relevant interest - Licence 641746) Pontoon (relevant interest - Licence 641746) Ramp (relevant interest - Licence 641746) Reclamation (relevant interest - Licence 641746) Seawall (relevant interest - Licence 641746)

Schedule

Column 2

Reserve No. 56146 Public Purpose: Generally Notified: 11-May-1923

File Reference: R56146/PURP1384/001

Column 1

Jetty (relevant interest - Licence 643087) Pontoon (relevant interest - Licence 643087) Ramp (relevant interest - Licence 643087)

Schedule

Column 2

Reserve No. 56146 Public Purpose: Generally Notified: 11-May-1923

File Reference: R56146/PURP1385/001

Column 1

Deck (relevant interest - Licence 642481)
Jetty (relevant interest - Licence 642481)
Pontoon (relevant interest - Licence 642481)
Ramp (Timber) (relevant interest - Licence 642481)
Reclamation (relevant interest - Licence 642481)
Seawall (relevant interest - Licence 642481)
Sliprails (relevant interest - Licence 642481)
Slipway (relevant interest - Licence 642481)
Steps (relevant interest - Licence 642481)

Schedule

Column 2

Reserve No. 1011268

Public Purpose: Future Public Requirements

Notified: 3-Feb-2006

File Reference: R1011268/PURP1482/001

Column 1

Berthing Area (relevant interest - Licence 642567) Piles (relevant interest - Licence 642567) Pontoon (relevant interest - Licence 642567) Ramp (relevant interest - Licence 642567)

Schedule

Column 2

Reserve No. 1011268

Public Purpose: Future Public Requirements

Notified: 3-Feb-2006

File Reference: R1011268/PURP1483/001

Column 1

Jetty (relevant interest - Licence 644789) Sliprails (relevant interest - Licence 644789) Slipway (relevant interest - Licence 644789)

Schedule

Column 2

Reserve No. 1011268

Public Purpose: Future Public Requirements

Notified: 3-Feb-2006

File Reference: R1011268/PURP1484/001

Column 1

Jetty (relevant interest - Licence 646562) Pontoon (relevant interest - Licence 646562) Ramp (relevant interest - Licence 646562) Reclamation (relevant interest - Licence 646562) Seawall (relevant interest - Licence 646562) Steps (relevant interest - Licence 646562)

Schedule

Column 2

Reserve No. 1011268

Public Purpose: Future Public Requirements

Notified: 3-Feb-2006

File Reference: R1011268/PURP1485/001

Column 1

Jetty (relevant interest - Licence 675410)

Schedule

Column 2

Reserve No. 1011268

Public Purpose: Future Public Requirements

Notified: 3-Feb-2006

File Reference: R1011268/PURP1486/001

Column 1

Jetty (relevant interest - Licence 642589) Pontoon (relevant interest - Licence 642589) Ramp (relevant interest - Licence 642589) Reclamation (relevant interest - Licence 642589) Seawall (relevant interest - Licence 642589) Sliprails (relevant interest - Licence 642589)

Schedule

Column 2

Reserve No. 1011268

Public Purpose: Future Public Requirements

Notified: 3-Feb-2006

File Reference: R1011268/PURP1487/001

Column 1

Berthing Area (relevant interest - Licence 641746) Berthing Area (relevant interest - Licence 641746) Jetty (relevant interest - Licence 641746) Pontoon (relevant interest - Licence 641746) Ramp (relevant interest - Licence 641746) Reclamation (relevant interest - Licence 641746) Seawall (relevant interest - Licence 641746)

Schedule

Column 2

Reserve No. 1011268

Public Purpose: Future Public Requirements

Notified: 3-Feb-2006

File Reference: R1011268/PURP1488/001

Column 1

Jetty (relevant interest - Licence 643087) Pontoon (relevant interest - Licence 643087) Ramp (relevant interest - Licence 643087)

Schedule

Column 2

Reserve No. 1011268

Public Purpose: Future Public Requirements

Notified: 3-Feb-2006

File Reference: R1011268/PURP1489/001

ORDER

Transfer of Crown Road to a Council

In pursuance of the provisions of Section 152I of the Roads Act 1993, the Crown road specified in Schedule 1 is transferred to the roads authority specified in Schedule 2 hereunder as from the date of publication of this notice and as from that date the road specified in Schedule 1 ceases to be a Crown road.

> The Hon. Stephen Kamper MP Minister for Lands and Property

SCHEDULE 1

Parish: **Gumly Gumly** Wynyard County: Land District: Wagga Wagga

Wagga Wagga City Council LGA:

DESCRIPTION: Crown Road Crown public road east of Lot 1 DP 1085667 and Lot 1 DP

305732 being north of Lot 87 and 88 DP 751732 being 20.115 metres wide and 716m meters long, known as Bakers Lane North, with an area

of 1.52 ha classified as non-urban.

SCHEDULE 2



Roads Authority: Wagga Wagga City Council

DPIE Ref: 25/02601

${\it CROWN LAND MANAGEMENT\ ACT\ 2016} \\ {\it NOTICE-CROWN\ LAND\ TO\ BE\ USED\ OR\ OCCUPIED\ FOR\ OTHER\ PURPOSE\ UNDER\ S\ 2.18(2)(b)}$

Pursuant to section 2.18(2)(b) of the Crown Land Management Act 2016, the Crown land specified in Column 2 of the following Schedule is proposed to be used or occupied under a relevant interest granted for the purpose(s) specified in Column 1 of the following Schedule.

The Hon. Stephen Kamper MP Minister for Lands and Property

Column 1

Pump Site (relevant interest - Licence 671558)

Schedule

Column 2

Reserve No. 56146 Public Purpose: Generally Notified: 11-May-1923

File Reference: R56146/PURP1376/001

Column 1

Pump Site (relevant interest - Licence 671558)

Schedule

Column 2 Reserve No. 1011268

Public Purpose: Future Public Requirements

Notified: 3-Feb-2006

File Reference: R1011268/PURP1480/001

Column 1

Pipeline (relevant interest - Licence 671558)

Schedule

Column 2

Reserve No. 1630

Public Purpose: Water Supply, Access

Notified: 16-Sep-1876

File Reference: R1630/PURP001/001

Column 1

Pipeline (relevant interest - Licence 671558)

Schedule

Column 2 Reserve No. 1632

Public Purpose: Public Traffic, Travelling Stock

Notified: 16-Sep-1876

File Reference: R1632 (1002503)/PURP001/001

Column 1

Berthing Area (relevant interest - Licence 645214) Marina (relevant interest - Licence 645214) Pontoon (relevant interest - Licence 645214) Ramp (relevant interest - Licence 645214) Schedule

Column 2

Reserve No. 56146 Public Purpose: Generally Notified: 11-May-1923

File Reference: R56146/PURP1377/001

Column 1

Berthing Area (relevant interest - Licence 645214) Marina (relevant interest - Licence 645214) Pontoon (relevant interest - Licence 645214) Ramp (relevant interest - Licence 645214) Schedule

Column 2

Reserve No. 1011268

Public Purpose: Future Public Requirements

Notified: 3-Feb-2006

File Reference: R1011268/PURP1481/001

Column 1

Column 1

Berthing Area (relevant interest - Licence 645214) Marina (relevant interest - Licence 645214) Pontoon (relevant interest - Licence 645214) Ramp (relevant interest - Licence 645214)

Power/Transmission Line (relevant interest - Licence 676917)

Schedule

Column 2

Reserve No. 1012329

Public Purpose: Access And Public Requirements, Rural Services, Tourism Purposes And Environmental And Heritage Conservation

Notified: 8-Sep-2006

File Reference: R1012329/PURP008/001

Schedule

Column 2

Reserve No. 90616

Public Purpose: Travelling Stock

Notified: 14-Feb-1975

File Reference: R90616/PURP001/001

CROWN LAND MANAGEMENT ACT 2016 NOTICE - CROWN LAND TO BE USED OR OCCUPIED FOR OTHER PURPOSE UNDER S 2.18(2)(b)

Pursuant to section 2.18(2)(b) of the Crown Land Management Act 2016, the Crown land specified in Column 2 of the following Schedule is proposed to be used or occupied under a relevant interest granted for the purpose(s) specified in Column 1 of the following Schedule.

The Hon. Stephen Kamper MP Minister for Lands and Property

Column 1

Access (relevant interest - Licence 677496) Access (relevant interest - Licence 677498)

Schedule

Column 2

Reserve No. 86770 Public Purpose: Rubbish Depot Notified: 14-Jun-1968

File Reference: R86770/PURP001/001

Schedule

Column 2

Reserve No. 36470

Public Purpose: Trigonometrical Purposes

Notified: 17-Oct-1903

File Reference: R36470/PURP009/001

Column 1

Communication Facilities (relevant interest - Licence 677531)

Access (relevant interest - Licence 677531)

Communication Facilities (relevant interest - Licence 677532)

Access (relevant interest - Licence 677532)

Communication Facilities (relevant interest - Licence 677534)

Access (relevant interest - Licence 677534)

Schedule

Column 2

Reserve No. 26951

Public Purpose: Trigonometrical Purposes

Notified: 27-Nov-1897

File Reference: R26951/PURP002/002

Column 1

Communication Facilities (relevant interest - Licence 677538)

Access (relevant interest - Licence 677538)

Communication Facilities (relevant interest - Licence 677539)

Access (relevant interest - Licence 677539)

Communication Facilities (relevant interest - Licence 677541)

Access (relevant interest - Licence 677541)

ORDER

TRANSFER OF CROWN ROAD TO A COUNCIL

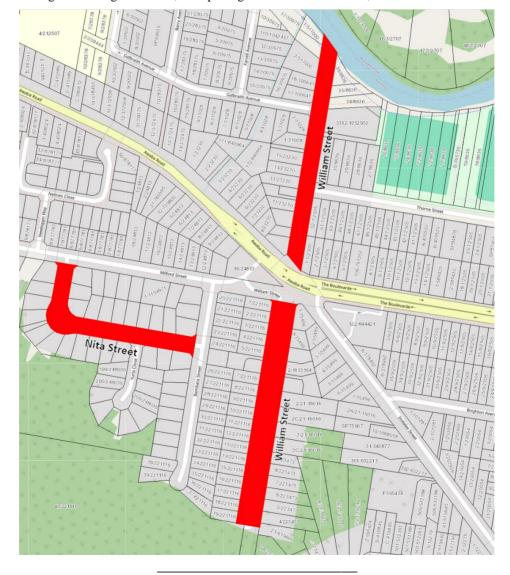
In pursuance of the provisions of Section 152(I) of the *Roads Act 1993*, the Crown Road specified in Schedule 1 is transferred to the roads authority specified in Schedule 2 hereunder as from the date of publication of this notice and as from that date the road specified in Schedule 1 ceases to be a Crown road.

The Hon. Stephen Kamper MP Minister for Lands and Property

Schedule 1

Parish: Awaba, County: Northumberland Land District: Newcastle, LGA: Lake Macquarie Area: Approximately 20,256.53m2 Road Type: Urban

Description: Public Crown Road known as William Street, Toronto commencing at the north western corner of Lot 36 DP 8636, extending south 640.24m to the southern boundary of Lot 19 DP221116. Whole Crown Road known as Nita Street commencing from its intersection with Bambara Street travelling 255.59m to its intersection with Milford Street. Both roads shown by the red shading on the diagram below, coimprising a combined area of 20,256.53m2.



Schedule 2

Roads Authority: Lake Macquarie City Council File Reference: 25/01029

CROWN LAND MANAGEMENT ACT 2016 APPOINTMENT OF CROWN LAND MANAGER

Pursuant to clause 3.3 of Part 3 to the *Crown Land Management Act 2016*, the persons specified in Schedule 1 hereunder are appointed, for the terms of office specified in that Schedule, as Crown land manager of the land referred to in Schedule 2.

It is a condition of the appointment that the performance of duties as Crown land manager must be in compliance with the code of conduct adopted under section 440 of the *Local Government Act 1993*.

Schedule 1	
Schedule 2	
	2020220

CROWN LAND MANAGEMENT ACT 2016 APPOINTMENT OF CROWN LAND MANAGER

Pursuant to clause 3.3 of Part 3 to the *Crown Land Management Act 2016*, the persons specified in Schedule 1 hereunder are appointed, for the terms of office specified in that Schedule, as Crown land manager of the land referred to in Schedule 2.

It is a condition of the appointment that the performance of duties as Crown land manager must be in compliance with the code of conduct adopted under section 440 of the *Local Government Act 1993*.

The Hon. Stephen Kamper MP		
Minister for Lands and Property		
	Schedule 1	
Muswellbrook Shire Council (ABN: 86 864 180 944)		
For a term commencing 27-Jun-2025		
-	Schedule 2	
Reserve No. 1011548		
Reserve Purpose: Public Recreation, Community Purposes		
Notified: 5-May-2006		
File Reference: R1011548/MGT002/003		

CROWN LAND MANAGEMENT ACT 2016 REVOCATION OF RESERVATION OF CROWN LAND

Pursuant to Section 2.11 of the *Crown Land Management Act 2016*, the reservation of Crown land specified in Column 1 of the Schedule hereunder is revoked to the extent specified in Column 2 of the Schedule hereunder.

The Hon. Stephen Kamper, MP Minister for Lands and Property

Schedule

Column 1

Reserve No: 587 Land District: Wentworth

Local Government Area: Wentworth

Locality: Wentworth

Public Purpose: Travelling Stock and Camping

Notified: 24 March 1884 File Reference: 12/06998#04 Column 2

The part of reserve 587 overlaying

Lot 1 DP 1181118.

Parish Tapio County Wentworth.

Area: about 20 ha

This part co-exists with Western Lands

Lease 16332

CROWN LAND MANAGEMENT ACT 2016 APPOINTMENT OF STATUTORY LAND MANAGER BOARD MEMBERS

Pursuant to clause 4(1) of Schedule 5 to the *Crown Land Management Act 2016*, the persons specified in Column 1 of the Schedule hereunder are appointed, for the terms of office specified in that Column, as board members for the statutory land manager specified opposite in Column 2, which has been appointed as Crown land manager of the land referred to in Column 3 of the Schedule. It is a condition of the appointment that the board member must comply with the Department of Planning, Housing and Infrastructure - Crown Lands *Crown reserve code of conduct: For non-council Crown land managers and commons trusts* (as may be amended or replaced from time to time).

The Hon. Stephen Kamper MP Minister for Lands and Property

Ms Belinda-Jane Heffernan

Column 1

Schedule

Column 2

Candelo Showground Land Manager

Column 3 Reserve No. 580106

Purpose: Showground

Notified: 19-Sep-1884

топпец. 13-вер-1804

For a term commencing date of this notice and expiring 11-Sep-2029

File Reference: SLM/APP1085/001

CROWN LAND MANAGEMENT ACT 2016 APPOINTMENT OF STATUTORY LAND MANAGER BOARD MEMBERS

Pursuant to clause 4(1) of Schedule 5 to the *Crown Land Management Act 2016*, the persons specified in Column 1 of the Schedule hereunder are appointed, for the terms of office specified in that Column, as board members for the statutory land manager specified opposite in Column 2, which has been appointed as Crown land manager of the land referred to in Column 3 of the Schedule. It is a condition of the appointment that the board member must comply with the Department of Planning, Housing and Infrastructure - Crown Lands *Crown reserve code of conduct: For non-council Crown land managers and commons trusts* (as may be amended or replaced from time to time).

The Hon. Stephen Kamper MP Minister for Lands and Property

Schedule

Column 1Column 2Mr Frederick Guy HoolihanHampton Park Reserve Land Manager

(re-appointment)

Mr Glenn Raymond Campbell (re-appointment)

Mr Rodney Wayne Campbell (re-appointment)

Mr Jonathon McDonald

Mr Reginald Edgar Boyd (re-appointment)

Mr Matthew Robert McDonald (re-appointment)

For a term commencing date of this notice and expiring 08-May-2030

Column 3

Reserve No. 590012

Purpose: Park

Notified: 16-Jul-1904

File Reference: SLM/APP1103/001

CROWN LAND MANAGEMENT ACT 2016 APPOINTMENT OF STATUTORY LAND MANAGER BOARD MEMBERS

Pursuant to clause 4(1) of Schedule 5 to the Crown Land Management Act 2016, the persons specified in Column 1 of the Schedule hereunder are appointed, for the terms of office specified in that Column, as board members for the statutory land manager specified opposite in Column 2, which has been appointed as Crown land manager of the land referred to in Column 3 of the Schedule. It is a condition of the appointment that the board member must comply with the Department of Planning, Housing and Infrastructure - Crown Lands Crown reserve code of conduct: For non-council Crown land managers and commons trusts (as may be amended or replaced from time to time).

The Hon. Stephen Kamper MP Minister for Lands and Property

Schedule

Column 1

Mr Kenneth Brien

For a term commencing date of this notice and expiring 2-Apr-2030

Column 3 Column 2

Manager

Koorawatha Showground Land Reserve No. 30102 Purpose: **Public Recreation** Notified: 28-Oct-1899

File Reference: SLM/APP1144/001

CROWN LAND MANAGEMENT ACT 2016 APPOINTMENT OF STATUTORY LAND MANAGER BOARD MEMBERS

Pursuant to clause 4(1) of Schedule 5 to the Crown Land Management Act 2016, the persons specified in Column 1 of the Schedule hereunder are appointed, for the terms of office specified in that Column, as board members for the statutory land manager specified opposite in Column 2, which has been appointed as Crown land manager of the land referred to in Column 3 of the Schedule. It is a condition of the appointment that the board member must comply with the Department of Planning, Housing and Infrastructure - Crown Lands Crown reserve code of conduct: For non-council Crown land managers and commons trusts (as may be amended or replaced from time to time).

The Hon. Stephen Kamper MP Minister for Lands and Property

Schedule

Spring Plains Public Hall Land

Column 2

Manager

Column 1 Mr Thomas Wilson (re-appointment)

Mr Benjamin George Watson (re-appointment)

Mr Thomas Cameron

Mr James Hall

Mr Angus Colin L'Estrange Moore (re-appointment)

For a term commencing date of this notice and expiring 08-May-2030

Column 3 Reserve No. 58595

Purpose: Public Hall Public Recreation Notified: 19-Feb-1926

File Reference: SLM/APP1055/001

GRANTING OF A WESTERN LANDS LEASE CROWN LAND MANAGEMENT ACT 2016

IT is hereby notified that under the provisions of Section 5.3 and 5.16(2) of the *Crown Land Management Act 2016*, the Western Lands Lease(s) of the land specified in the following Schedule have been granted effective 1 March 2025. The lease term is perpetual.

The leases are subject to the provisions of the *Crown Land Management Act 2016* and the Regulations thereunder and to the conditions as published in the Government Gazette of 25 October 2024, Notice Reference [NSWGG-2024-416-6].

The land is to be used only for the purpose for which the lease is granted.

The leases are also subject to Schedule 1A of the Ongoing Tenures (including White Cliffs) Indigenous Land Use Agreement (Body Corporate Agreement).

The Hon. Stephen Kamper, M.P. Minister for Lands and Property

SCHEDULE

Administrative District: Wilcannia Parish: Kirk County: Yungnulgra

Locality: White Cliffs LGA: Central Darling

WLL No.	Name of Lessee	File Ref.	Folio ID (Lot/DP)	Surface Area (m2)	Underground Component	Purpose
15358	Anthony William CULLEN	23/07474	24/1297338	2860	Yes	Urban (Residential)
15361	Peter Robert INDERMUHLE	23/07478	9/1297342; 10/1297342	5823	Yes	Urban (Residential)
15385	Shannon Walter FORREST & Roslyn Fay FORREST as Tenants in Common in Equal Shares	23/07410	43/1297342	7218	Yes	Urban (Residential)
15416	Nigel Keith KERR & Andy Murray KERR a Joint Tenants	23/08314	40/1297342	1073	Yes	Urban (Residential)